Name	Index Number
312/1	Candidate's Signature
GEOGRAPHY	
Paper 1	Date
Nov. 2016	
$2\frac{3}{4}$ hours	



**THE KENYA NATIONAL EXAMINATIONS COUNCIL Kenya Certificate of Secondary Education** GEOGRAPHY **Paper 1** 2<sup>3</sup>/<sub>4</sub> hours

#### **Instructions to candidates**

- (a) This paper has two sections; A and B.
- (b) Answer all the questions in section A.
- (c) Answer question 6 and any other two questions from section B.
- (d) All answers must be written in the answer booklet provided.
- (e) This paper consists of 7 printed pages.
- (f) Candidates should check the question paper to ascertain that all the pages are printed as indicated and that no questions are missing.
- (g) Candidates should answer the questions in English.



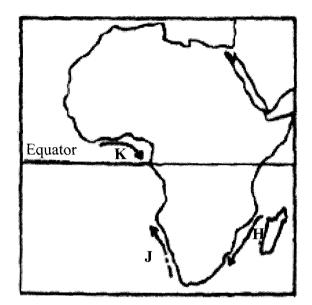
# Kenya Certificate of Secondary Education 2016

## 2

## **SECTION A**

#### Answer all the questions in this section.

- 1. (a) How does a sea breeze occur?
  - (b) Use the map of Africa below to answer question (b) (i)



	(i) Name the ocean currents marked <b>H</b> , <b>J</b> and <b>K</b> .		(3 marks)
	(ii)	State <b>two</b> effects of a warm ocean current on the adjacent coastlands.	(2 marks)
(a)	Nam	e <b>two</b> types of boundaries according to the plate tectonic theory.	(2 marks)
(b)	Give	three effects of the movement of tectonic plates.	(3 marks)

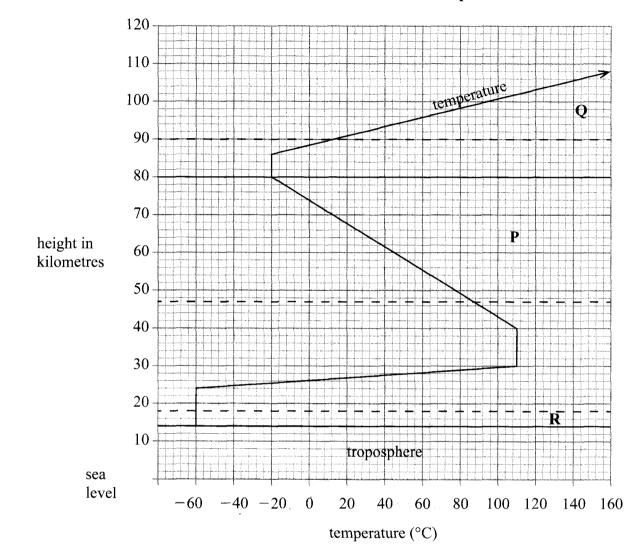
916018

2.

(2 marks)

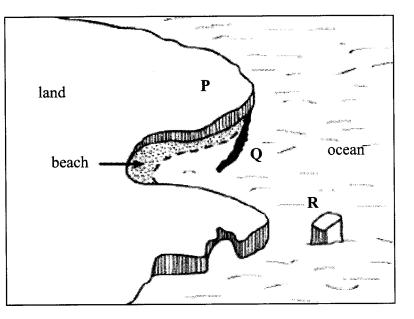
3

**3.** The diagram below represents the structure of the atmosphere. Use it to answer question (a).



The Structure of the Atmosphere

- (a) Name:
  - (i) The parts marked P and Q. (2 marks)
    (ii) The layer of discontinuity marked R. (1 mark)
- (b) State two characteristics of weather conditions in the troposphere. (2 marks)



The diagram below shows coastal features. 4.

(a)	Name the features marked P, Q and R.	(3 marks)
(b)	State two conditions necessary for the formation of a beach.	(2 marks)
Nam	e the <b>three</b> major deserts in Africa.	(3 marks)

5. Name the three major deserts in Africa.



#### **SECTION B**

Answer question 6 and any other two questions from this section.

6.	Study the map of Kitale 1:50,000 (sheet 75/3) provided and answer the following questions.			
	(a)	(i)	Identify two human made features found at the grid square 2320.	(2 marks)
		(ii)	What is the altitude of the highest point in the area covered by the map	? (2 marks)
		(iii)	Give three types of natural vegetation found in the area covered by the	map. (3 marks)
	(b)	(i)	What is the bearing of the air photo principal point at grid square 3426 air photo principal point at grid square 2931?	from the (2 marks)
		(ii)	Measure the distance of the dry weather road (C640) from the junction (345142) from the junction at point N (416201) Give your answer in ki	· ·
	(c)	(i)	Using a scale of 1 cm to represent 40 metres, draw a cross-section from reference 410180 to grid reference 500180.	grid (4 marks)
		(ii)	On the cross-section mark and name the following:	
			• a dry weather road;	(1 mark)
			River Kaptarit	(1 mark)
			• a ridge.	(1 mark)
		(iii)	Calculate the (VE) vertical exaggeration of the section.	(2 marks)
	(d)	Citing	g evidence from the map, identify five social services offered in Kitale.	(5 marks)



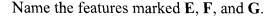
Turn over

7.	(a)	(i)	Name two types of submerged highland coasts.	(2 marks)
		(ii)	Identify two resultant features of the emerged highland coasts.	(2 marks)
	(b)	State	three factors influencing deposition by ocean waves.	(3 marks)
	(c)	With featu	astal	
		(i)	Fringing reef;	(5 marks)
		(ii)	Spit.	(5 marks)
	(d)	Expla	ain the significance of oceans to human activities.	(8 marks)
8.	(a)	(i)	What is a lake?	(2 marks)
		(ii)	Name <b>two</b> crater lakes in Kenya.	(2 marks)
	(b)	Desc	ribe how each of the following lakes are formed:	
		(i)	corrie lake;	(4 marks)
		(ii)	oasis;	(4 marks)
		(iii)	lagoon.	(4 marks)
	(c)	(i)	Give three reasons why some lakes in Kenya have saline water.	(3 marks)
		(ii)	Explain how each of the following has affected lakes in Kenya:	
			• deforestation	(2 marks)
			• industrialisation	(2 marks)
			• water needs.	(2 marks)

9. (a) (i) Name three types of faults. (ii) Apart from compressional forces, explain two other processes that may cause faulting. (4 marks) (b) With the aid of diagrams, describe how compressional forces may have led to the formation of the Great Rift Valley. (8 marks) (c) Explain five ways in which faulting is of significance to human activities. (10 marks) 10. (a) Differentiate between magma and lava.

7

(b) The diagram below shows some intrusive volcanic features.



(d)

(c) Describe how the following features are formed and for each give an example from Kenya:

(i)	a crater	(3 marks)
(ii)	a geyser	(5 marks)
(iii)	a lava plateau.	(4 marks)
Expla	in <b>four</b> ways in which volcanic features influence human activities.	(8 marks)

THIS IS THE LAST PRINTED PAGE

Kenya Certificate of Secondary Education 2016

LACCOLITH Ε rocks of the earth's crust G F

(3 marks)

(3 marks)

(2 marks)



# **BLANK PAGE**